#### National Weather Service

National Weather Service - Newport/Morehead City, NC

## **Tropical Storm Idalia Briefing**

11:30 AM

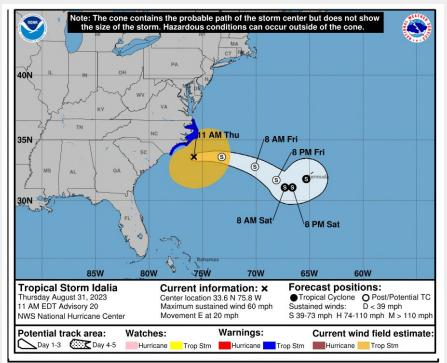
Thursday, Aug 31, 2023

What has changed: No major changes. This will be our final briefing.



#### Situation Overview

#### Tropical Storm Idalia



**NOTE:** Do not focus on the exact track.

<u>Impacts can occur well outside the area enclosed by the cone.</u>

 Impacts will continue into Friday, even as Idalia moves away from our area.

 This is a good reminder that impacts can occur well away from the center of the storm or forecast "cone".

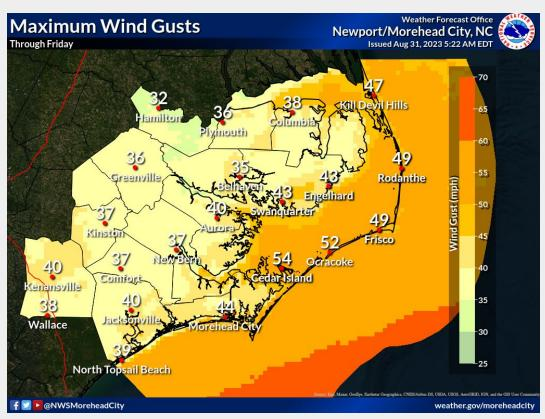
Last updated: 8/31/2023 11:00 AM EDT

National Weather Service - Newport/Morehead City, NC



#### **Maximum Wind Gusts**

Tropical Storm Idalia

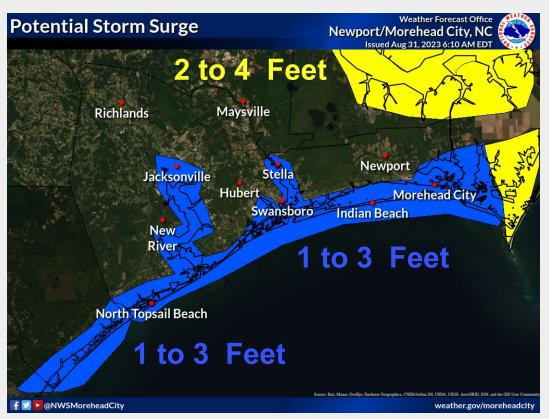


 Highest wind speeds expected near the coast.

 Strongest winds are anticipated to continue through this evening.



Tropical Storm Idalia



Moderate impact

(Yellow shaded areas):

Areas of inundation with moderate damage to marinas, docks.

Elevated impact

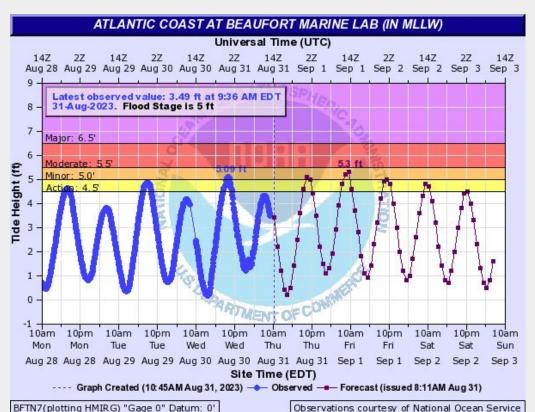
(Blue Shaded Areas):

Localized inundation, mainly along immediate shorelines and in low-lying spots.



### **Expected River Flooding**

Tropical Storm Idalia



 Elevated water levels through Friday night.

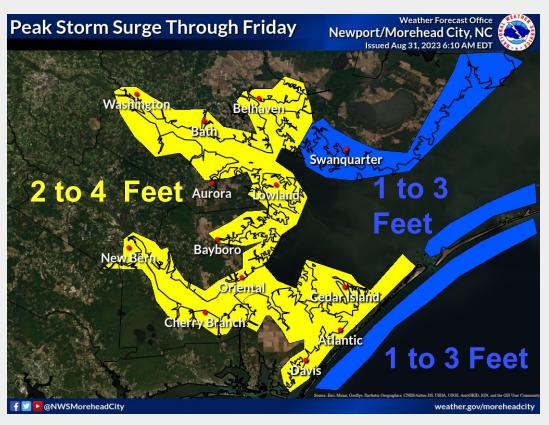
 Minor inundation in low-lying areas adjacent to the sounds/water.

Last updated: 8/31/2023 11:00 AM EDT

National Weather Service - Newport/Morehead City, NC



**Tropical Storm Idalia** 



Moderate impact

(Yellow shaded areas):

Areas of inundation with moderate damage to marinas and docks.

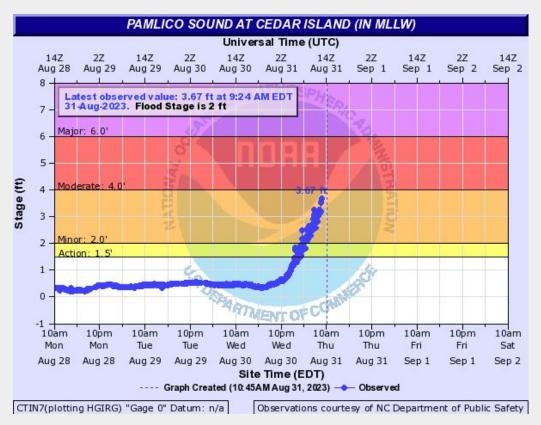
Elevated impact

(Blue Shaded Areas):

Localized inundation, mainly along immediate shorelines and in low-lying spots.



Tropical Storm Idalia



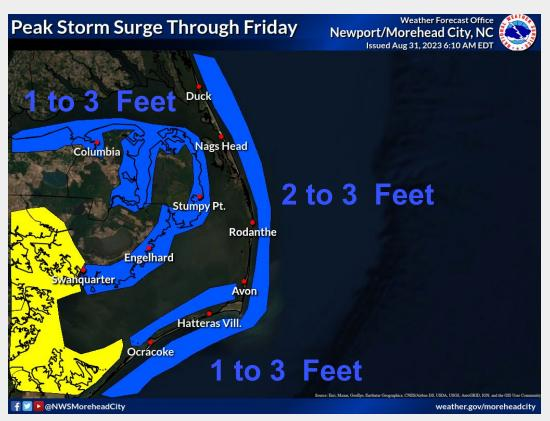
Water levels will continue to rise into the afternoon.

Period of highest impact is now into early evening.

 Elevated water levels through Friday night.



Tropical Storm Idalia



Elevated impact

(Blue Shaded Areas):

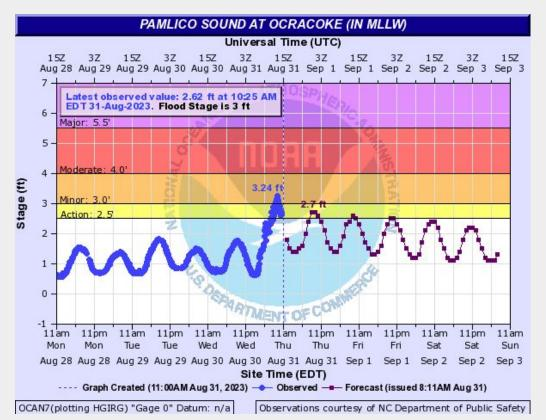
Localized inundation, mainly along immediate shorelines and in low-lying spots.

Ocean overwash, likely impacting NC-12, especially at periods of high tide (This evening/Friday Morning).

Moderate beach erosion.



Tropical Storm Idalia



 Winds have shifted into the north and are very strong.

 Carefully watching next high tide and wind direction through this evening.

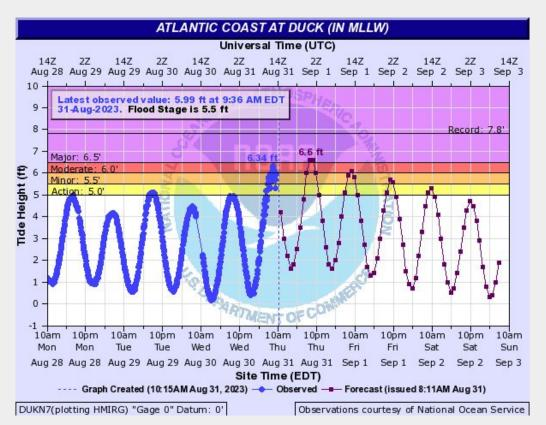
 Water level may be close or even exceed to what we have seen already.

Last updated: 8/31/2023 11:00 AM EDT

National Weather Service - Newport/Morehead City, NC



#### Tropical Storm Idalia



 High tide this evening, higher than this morning.

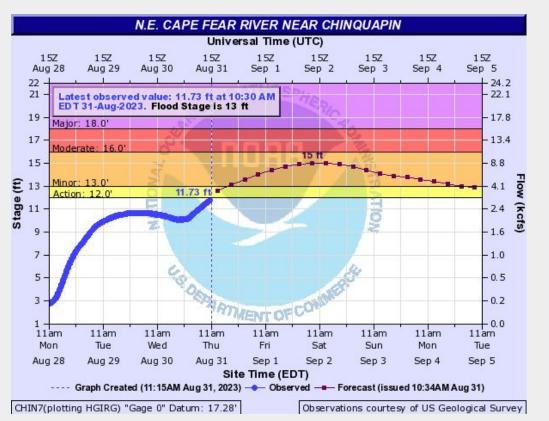
 Period of highest impact this evening, with overwash likely across portions of NC 12.

 Elevated water levels through multiple tides into Saturday morning.



### **Expected River Flooding**

Tropical Storm Idalia



 Already elevated river levels in the NE Cape Fear basin as a result of heavy rainfall earlier this week.

 This will introduce a greater river flood potential as a result of heavy rainfall from Idalia.

 Forecast to crest around 15 ft. Saturday morning.



#### **Expected River Flooding**

#### Tropical Storm Idalia



 Though river levels are currently below normal, the Trent River is expected to rapidly rise through the day and into Friday.

 Currently forecast to crest just below minor flood stage Friday morning.



# Next Briefing: Final Briefing Call the office if you need additional help.



